GAM RUN 19-017: LLANO ESTACADO UNDERGROUND WATER CONSERVATION DISTRICT GROUNDWATER MANAGEMENT PLAN

Andrew Denham and Shirley Wade, Ph.D., P.G. Texas Water Development Board Groundwater Division Groundwater Availability Modeling Department (512) 936-0883 July 19, 2019



Cynthia K. Ridgeway is the Manager of the Groundwater Availability Modeling Department and is responsible for oversight of work performed by Andrew Denham under her direct supervision. The seal appearing on this document was authorized by Cynthia K. Ridgeway, P.G. 471 on July 19, 2019.

This page is intentionally blank.

GAM RUN 19-017: LLANO ESTACADO UNDERGROUND WATER CONSERVATION DISTRICT GROUNDWATER MANAGEMENT PLAN

Andrew Denham and Shirley Wade, Ph.D., P.G. Texas Water Development Board Groundwater Division Groundwater Availability Modeling Department (512) 936-0883 July 19, 2019

EXECUTIVE SUMMARY:

Texas State Water Code, Section 36.1071, Subsection (h) (Texas Water Code, 2011), states that, in developing its groundwater management plan, a groundwater conservation district shall use groundwater availability modeling information provided by the Executive Administrator of the Texas Water Development Board (TWDB) in conjunction with any available site-specific information provided by the district for review and comment to the Executive Administrator.

The TWDB provides data and information to the Llano Estacado Underground Water Conservation District in two parts. Part 1 is the Estimated Historical Water Use/State Water Plan dataset report, which will be provided to you separately by the TWDB Groundwater Technical Assistance Department. Please direct questions about the water data report to Mr. Stephen Allen at 512-463-7317 or <u>stephen.allen@twdb.texas.gov</u>. Part 2 is the required groundwater availability modeling information and this information includes:

- 1. the annual amount of recharge from precipitation, if any, to the groundwater resources within the district;
- 2. for each aquifer within the district, the annual volume of water that discharges from the aquifer to springs and any surface-water bodies, including lakes, streams, and rivers; and
- 3. the annual volume of flow into and out of the district within each aquifer and between aquifers in the district.

GAM Run 19-017: Llano Estacado Underground Water Conservation District Management Plan July 19, 2019 Page 4 of 14

The groundwater management plan for the Llano Estacado Underground Water Conservation District should be adopted by the district on or before June 17, 2020 and submitted to the executive administrator of the TWDB on or before July 17, 2020. The current management plan for the Llano Estacado Underground Water Conservation District expires on September 15, 2020.

Information for the Ogallala, Edwards-Trinity (High Plains), and Dockum aquifers located within the Llano Estacado Underground Water Conservation District is from version 1.01 of the groundwater availability model for the High Plains Aquifer System (Deeds and Jigmond, 2015).

This report replaces the results of GAM Run 14-002 (Kohlrenken, 2014), as GAM Run 19-017 includes results from the groundwater availability model for the High Plains Aquifer System (Deeds and Jigmond, 2015), which was released after GAM Run 14-002. Tables 1, 2, and 3 summarize the groundwater availability model data required by statute, and Figures 1, 2, and 3 show the area of the model from which the values in the table were extracted. If, after review of the figures, the Llano Estacado Underground Water Conservation District determines that the district boundaries used in the assessment do not reflect current conditions, please notify the TWDB immediately.

METHODS:

In accordance with the provisions of the Texas State Water Code, Section 36.1071, Subsection (h), the groundwater availability model for the High Plains Aquifer System was used to estimate information for the Llano Estacado Underground Water Conservation District groundwater management plan. Water budgets were extracted and averaged for the historical model periods (1980 to 2012) for the Ogallala, Edwards-Trinity (High Plains), and Dockum aquifers. We used ZONEBUDGET Version 3.01 (Harbaugh, 2009) to extract water budgets from the model results. The average annual water budget values for recharge, surface-water outflow, inflow to the district, and outflow from the district for the aquifers within the district are summarized in this report.

PARAMETERS AND ASSUMPTIONS:

High Plains Aquifer System

- We used version 1.01 of the groundwater availability model for the High Plains Aquifer System for this analysis. See Deeds and Jigmond (2015) for assumptions and limitations of the model.
- The model has four layers which represent the Ogallala Aquifer (Layer 1), the Edwards-Trinity (High Plains) Aquifer (Layer 2), and the Dockum Units (Layers 3 and 4). We lumped layers 3 and 4 for calculating water budgets in the Dockum Aquifer within the district.
- Water budgets for the aquifers within the district were averaged over the historical calibration period (1980 to 2012).
- The model was run with MODFLOW-NWT (Niswonger and others, 2011).

RESULTS:

A groundwater budget summarizes the amount of water entering and leaving the aquifers according to the groundwater availability model. Selected groundwater budget components listed below were extracted from the groundwater availability model results for the Ogallala, Edwards-Trinity (High Plains), and Dockum aquifers located within Llano Estacado Underground Water Conservation District and averaged over the historical calibration periods, as shown in Tables 1 through 3.

- 1. Precipitation recharge—the areally distributed recharge sourced from precipitation falling on the outcrop areas of the aquifers (where the aquifer is exposed at land surface) within the district.
- 2. Surface water outflow—the total water discharging from the aquifer (outflow) to surface water features such as streams, reservoirs, and springs.
- 3. Flow into and out of district—the lateral flow within the aquifer between the district and adjacent counties.
- 4. Flow between aquifers—the net vertical flow between the aquifer and adjacent aquifers or confining units. This flow is controlled by the relative water levels in each aquifer and aquifer properties of each aquifer or confining unit that define the amount of leakage that occurs.

The information needed for the district's management plan is summarized in Tables 1

GAM Run 19-017: Llano Estacado Underground Water Conservation District Management Plan July 19, 2019 Page 6 of 14

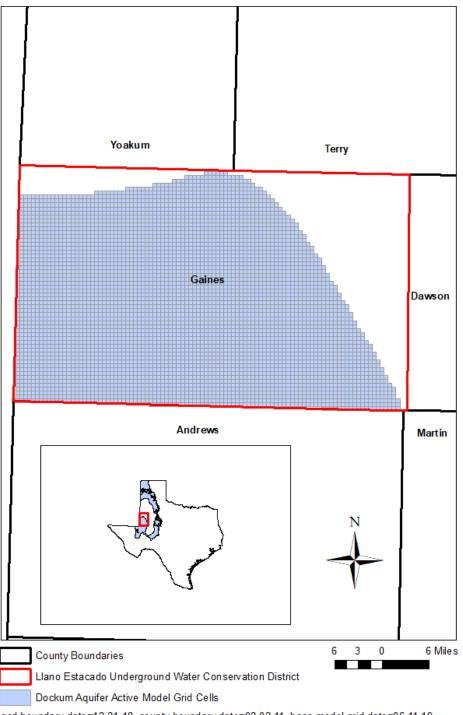
through 3. It is important to note that sub-regional water budgets are not exact. This is due to the size of the model cells and the approach used to extract data from the model. To avoid double accounting, a model cell that straddles a political boundary, such as a district or county boundary, is assigned to one side of the boundary based on the location of the centroid of the model cell. For example, if a cell contains two counties, the cell is assigned to the county where the centroid of the cell is located.

GAM Run 19-017: Llano Estacado Underground Water Conservation District Management Plan July 19, 2019 Page 7 of 14

TABLE 1.SUMMARIZED INFORMATION FOR THE DOCKUM AQUIFER FOR LLANO ESTACADO
UNDERGROUND WATER CONSERVATION DISTRICT'S GROUNDWATER MANAGEMENT
PLAN. ALL VALUES ARE REPORTED IN ACRE-FEET PER YEAR AND ROUNDED TO THE
NEAREST 1 ACRE-FOOT.

Management Plan requirement	Aquifer or confining unit	Results
Estimated annual amount of recharge from precipitation to the district	Dockum Aquifer	0
Estimated annual volume of water that discharges from the aquifer to springs and any surface water body including lakes, streams, and rivers	Dockum Aquifer	0
Estimated annual volume of flow into the district within each aquifer in the district	Dockum Aquifer	3
Estimated annual volume of flow out of the district within each aquifer in the district	Dockum Aquifer	8
Estimated net annual volume of flow between each aquifer in the district	From the Dockum Aquifer into other overlying units	1,889
	From the brackish ¹ portions of the Dockum Group into the Dockum Aquifer	15

¹ The Dockum Aquifer extent is delineated where groundwater contains less than 5,000 mg/l total dissolved solids (Ashworth and Hopkins, 1995).



gcd boundary date=12.21.18, county boundary date=02.02.11, hpas model grid date=06.11.19

FIGURE 1. AREA OF THE GROUNDWATER AVAILABILITY MODEL FOR THE DOCKUM AQUIFER FROM WHICH THE INFORMATION IN TABLE 1 WAS EXTRACTED (THE AQUIFER SYSTEM EXTENT WITHIN THE DISTRICT BOUNDARY).

TABLE 2.SUMMARIZED INFORMATION FOR THE EDWARDS-TRINITY (HIGH PLAINS) AQUIFER FOR LLANO
ESTACADO UNDERGROUND WATER CONSERVATION DISTRICT'S GROUNDWATER MANAGEMENT
PLAN. ALL VALUES ARE REPORTED IN ACRE-FEET PER YEAR AND ROUNDED TO THE NEAREST 1
ACRE-FOOT.

Management Plan requirement	Aquifer or confining unit	Results
Estimated annual amount of recharge from precipitation to the district	Edwards-Trinity (High Plains) Aquifer	0
Estimated annual volume of water that discharges from the aquifer to springs and any surface water body including lakes, streams, and rivers	Edwards-Trinity (High Plains) Aquifer	0
Estimated annual volume of flow into the district within each aquifer in the district	Edwards-Trinity (High Plains) Aquifer	6,524
Estimated annual volume of flow out of the district within each aquifer in the district	Edwards-Trinity (High Plains) Aquifer	389
Estimated net annual volume of flow between each aquifer in the district	From the Ogallala Aquifer into the Edwards-Trinity (High Plains) Aquifer	3,789
	From the Edwards-Trinity (High Plains) Aquifer into the Trinity and Fredericksburg Groups	996

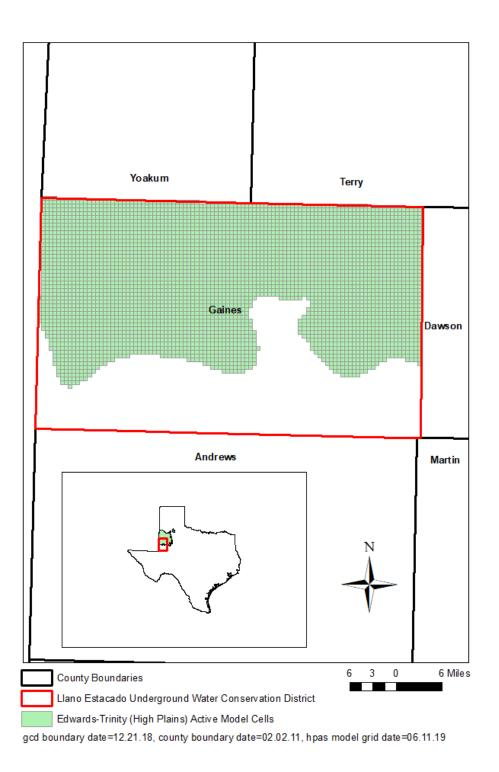
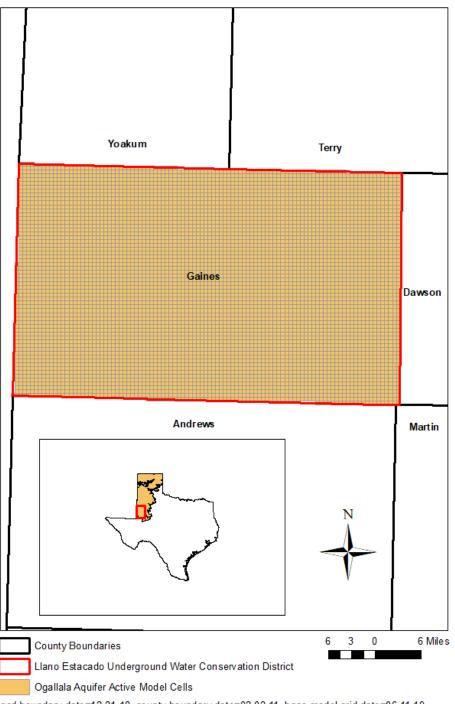


FIGURE 2. AREA OF THE GROUNDWATER AVAILABILITY MODEL FOR THE EDWARDS-TRINITY (HIGH PLAINS) AQUIFER FROM WHICH THE INFORMATION IN TABLE 2 WAS EXTRACTED (THE AQUIFER SYSTEM EXTENT WITHIN THE DISTRICT BOUNDARY).

TABLE 3.SUMMARIZED INFORMATION FOR THE OGALLALA AQUIFER THAT IS NEEDED FOR THE LLANO
ESTACADO UNDERGROUND WATER CONSERVATION DISTRICT'S GROUNDWATER MANAGEMENT
PLAN. ALL VALUES ARE REPORTED IN ACRE-FEET PER YEAR AND ROUNDED TO THE NEAREST 1
ACRE- FOOT.

Management Plan requirement	Aquifer or confining unit	Results
Estimated annual amount of recharge from precipitation to the district	Ogallala Aquifer	64,814
Estimated annual volume of water that discharges from the aquifer to springs and any surface water body including lakes, streams, and rivers	Ogallala Aquifer	2,304
Estimated annual volume of flow into the district within each aquifer in the district	Ogallala Aquifer	10,299
Estimated annual volume of flow out of the district within each aquifer in the district	Ogallala Aquifer	3,120
Estimated net annual volume of flow between each aquifer in the district	From the Ogallala Aquifer into the Edwards-Trinity (High Plains) Aquifer and other underlying formations	2,174



gcd boundary date=12.21.18, county boundary date=02.02.11, hpas model grid date=06.11.19

FIGURE 3. AREA OF THE GROUNDWATER AVAILABILITY MODEL FOR THE OGALLALA AQUIFER FROM WHICH THE INFORMATION IN TABLE 3 WAS EXTRACTED (THE AQUIFER SYSTEM EXTENT WITHIN THE DISTRICT BOUNDARY).

GAM Run 19-017: Llano Estacado Underground Water Conservation District Management Plan July 19, 2019 Page 13 of 14

LIMITATIONS:

The groundwater model used in completing this analysis is the best available scientific tool that can be used to meet the stated objective. To the extent that this analysis will be used for planning purposes and/or regulatory purposes related to pumping in the past and into the future, it is important to recognize the assumptions and limitations associated with the use of the results. In reviewing the use of models in environmental regulatory decision making, the National Research Council (2007) noted:

"Models will always be constrained by computational limitations, assumptions, and knowledge gaps. They can best be viewed as tools to help inform decisions rather than as machines to generate truth or make decisions. Scientific advances will never make it possible to build a perfect model that accounts for every aspect of reality or to prove that a given model is correct in all respects for a particular regulatory application. These characteristics make evaluation of a regulatory model more complex than solely a comparison of measurement data with model results."

A key aspect of using the groundwater model to evaluate historical groundwater flow conditions includes the assumptions about the location in the aquifer where historical pumping was placed. Understanding the amount and location of historical pumping is as important as evaluating the volume of groundwater flow into and out of the district, between aquifers within the district (as applicable), interactions with surface water (as applicable), recharge to the aquifer system (as applicable), and other metrics that describe the impacts of that pumping. In addition, assumptions regarding precipitation, recharge, and interaction with streams are specific to particular historical time periods.

Because the application of the groundwater model was designed to address regional-scale questions, the results are most effective on a regional scale. The TWDB makes no warranties or representations related to the actual conditions of any aquifer at a particular location or at a particular time.

It is important for groundwater conservation districts to monitor groundwater pumping and overall conditions of the aquifer. Because of the limitations of the groundwater model and the assumptions in this analysis, it is important that the groundwater conservation districts work with the TWDB to refine this analysis in the future given the reality of how the aquifer responds to the actual amount and location of pumping now and in the future. Historical precipitation patterns also need to be placed in context as future climatic conditions, such as dry and wet year precipitation patterns, may differ and affect groundwater flow conditions. GAM Run 19-017: Llano Estacado Underground Water Conservation District Management Plan July 19, 2019 Page 14 of 14

REFERENCES:

- Ashworth, J.B., and Hopkins, J., 1995, Aquifers of Texas: Texas Water Development Report 345, 69 p.
- Deeds, N.E., and Jigmond, M., 2015, Numerical model report for the High Plains Aquifer System groundwater availability model, 640 p., <u>http://www.twdb.texas.gov/groundwater/models/gam/hpas/HPAS_GAM_Numeric</u> <u>al_Report.pdf</u>
- Harbaugh, A. W., 2009, Zonebudget Version 3.01, A computer program for computing subregional water budgets for MODFLOW ground-water flow models, U.S. Geological Survey Groundwater Software.
- Kohlrenken, W., 2014, GAM Run 14-002: Llano Estacado Underground Water Conservation District Management Plan, 14 p., <u>http://www.twdb.texas.gov/groundwater/docs/GAMruns/GR14-002.pdf</u>
- National Research Council, 2007, Models in Environmental Regulatory Decision Making Committee on Models in the Regulatory Decision Process, National Academies Press, Washington D.C., 287 p., <u>http://www.nap.edu/catalog.php?record_id=11972</u>.
- Niswonger, R. G., Panday, S., and Ibaraki, M., 2011, MODFLOW-NWT, A Newtonian formulation for MODFLOW-2005: U.S. Geological Survey Techniques and Methods 6-A37, 44 p.

Texas Water Code, 2011, http://www.statutes.legis.state.tx.us/docs/WA/pdf/WA.36.pdf