
# GAM Run 19-002: High Plains Underground Water Conservation District No. 1 GROUNDWATER MANAGEMENT PLAN

Jerry Shi, Ph.D., P.G.
Texas Water Development Board
Groundwater Division
Groundwater Availability Modeling Department
512-463-5076
March 1, 2019





## GAM Run 19-002: High Plains Underground Water Conservation District No. 1 GROUNDWATER MANAGEMENT Plan

Jerry Shi, Ph.D., P.G.
Texas Water Development Board
Groundwater Division
Groundwater Availability Modeling Department
512-463-5076
March 1, 2019

### **EXECUTIVE SUMMARY:**

Texas Water Code, Section 36.1071(h) (Texas Water Code, 2011), states that, in developing its groundwater management plan, a groundwater conservation district shall use groundwater availability modeling information provided by the Executive Administrator of the Texas Water Development Board (TWDB) in conjunction with any available site-specific information provided by the district for review and comment to the Executive Administrator.

The TWDB provides data and information to the High Plains Underground Water Conservation District No. 1 in two parts. Part 1 is the Estimated Historical Water Use/State Water Plan dataset report, which will be provided to you separately by the TWDB Groundwater Technical Assistance Department. Please direct questions about the water data report to Mr. Stephen Allen at 512-463-7317 or <a href="mailto:stephen.allen@twdb.texas.gov">stephen.allen@twdb.texas.gov</a>. Part 2 is the required groundwater availability modeling information and this information includes:

- 1. the annual amount of recharge from precipitation, if any, to the groundwater resources within the district;
- 2. for each aquifer within the district, the annual volume of water that discharges from the aquifer to springs and any surface-water bodies, including lakes, streams, and rivers; and
- 3. the annual volume of flow into and out of the district within each aquifer and between aquifers in the district.

The groundwater management plan for the High Plains Underground Water Conservation District No. 1 should be adopted by the district on or before June 27, 2019, and submitted to the Executive Administrator of the TWDB on or before July 27, 2019. The current

GAM Run 19-002: High Plains Underground Water Conservation District No. 1 Groundwater Management Plan March 1, 2019 Page 4 of 13

management plan for the High Plains Underground Water Conservation District No. 1 expires on September 25, 2019.

This report replaces the results of GAM Run 11-009 (Aschenbach, 2011). GAM Run 19-002 includes results from the groundwater availability model for the High Plains Aquifer System (Deeds and Jigmond, 2015). This groundwater availability model supersedes the models used for GAM Run 11-009. Tables 1, 2 and 3 summarize the groundwater availability model data for the Ogallala Aquifer, the Edwards-Trinity (High Plains) Aquifer, and the Dockum Aquifer required by statute. Figures 1, 2, and 3 show the area of the models from which the values in the tables were extracted. If, after review of the figures, the High Plains Underground Water Conservation District No. 1 determines that the district boundaries used in the assessment do not reflect current conditions, please notify the TWDB at your earliest convenience.

### **METHODS:**

In accordance with the provisions of the Texas Water Code, Section 36.1071(h), the groundwater availability model for the High Plains Aquifer System was used to estimate information for the High Plains Underground Water Conservation District No. 1 management plan. Water budgets were extracted for the historical period (1980 through 2012). The water budgets were extracted from the models using ZONEBUDGET Version 3.01 (Harbaugh, 2009). The average annual water budget values for recharge, surfacewater outflow, inflow to the district, and outflow from the district for the aquifers within the district are summarized in this report.

### PARAMETERS AND ASSUMPTIONS:

### High Plains Aquifer System

- We used version 1.01 of the groundwater availability model for the High Plains Aquifer System for this analysis. See Deeds and Jigmond (2015) for assumptions and limitations of the model.
- The model has four layers which, in the area under the High Plains Underground Water District No. 1, represent the Ogallala Aquifer (Layer 1), the Edwards-Trinity (High Plains) Aquifer (Layer 2), and the Dockum Aquifer (Layers 3 and 4).

- Water budgets for the district were determined using the official aquifer boundaries from the associated model layers as described above.
- The model was run with MODFLOW-NWT (Niswonger and others, 2011).
- The groundwater discharge to surface water was calculated from the MODFLOW-NWT river and drain boundaries.

### **RESULTS:**

A groundwater budget summarizes the amount of water entering and leaving the aquifers according to the groundwater availability model. The groundwater budget components listed below and reported in Tables 1, 2, and 3 were extracted from the groundwater availability model results for the High Plains Aquifer System within High Plains Underground Water Conservation District No. 1 and averaged over the historical calibration periods.

- 1. Precipitation recharge—the areally distributed recharge sourced from precipitation falling on the outcrop areas of the aquifers (where the aquifer is exposed at land surface) within the district.
- 2. Surface-water outflow—the total water discharging from the aquifer (outflow) to surface-water features such as streams, reservoirs, and springs.
- 3. Flow into and out of district—the lateral flow within the aquifer between the district and adjacent counties.
- 4. Flow between aquifers—the net vertical flow between the aquifer and adjacent aquifers or confining units. This flow is controlled by the relative water levels in each aquifer and aquifer properties of each aquifer or confining unit that define the amount of leakage that occurs.

Water budgets are estimates because of the size of the model cells and the approach used to extract data from the model. To avoid double accounting, a model cell that straddles a political boundary, such as a district or county boundary, is assigned to one side of the boundary based on the location of the centroid of the model cell. For example, if a cell contains two counties, the cell is assigned to the county where the centroid of the cell is located.

GAM Run 19-002: High Plains Underground Water Conservation District No. 1 Groundwater Management Plan March 1, 2019 Page 6 of 13

TABLE 1. SUMMARIZED INFORMATION FOR THE OGALLALA AQUIFER FOR HIGH PLAINS UNDERGROUND WATER CONSERVATION DISTRICT NO. 1'S GROUNDWATER MANAGEMENT PLAN. ALL VALUES ARE REPORTED IN ACRE-FEET PER YEAR AND ROUNDED TO THE NEAREST 1 ACRE-FOOT.

Management Plan requirement	Aquifer or confining unit	Results
Estimated annual amount of recharge from precipitation to the district	Ogallala Aquifer	269,768
Estimated annual volume of water that discharges from the aquifer to springs and any surface-water body including lakes, streams, and rivers	Ogallala Aquifer	11,795
Estimated annual volume of flow into the district within each aquifer in the district	Ogallala Aquifer	38,953
Estimated annual volume of flow out of the district within each aquifer in the district	Ogallala Aquifer	49,518
Estimated net annual volume of flow between each aquifer in the district	From Edwards-Trinity (High Plains) Aquifer to Ogallala Aquifer	299
	From Dockum brackish portion to Ogallala Aquifer	12,600
	From Ogallala Aquifer to Dockum Aquifer	2,273

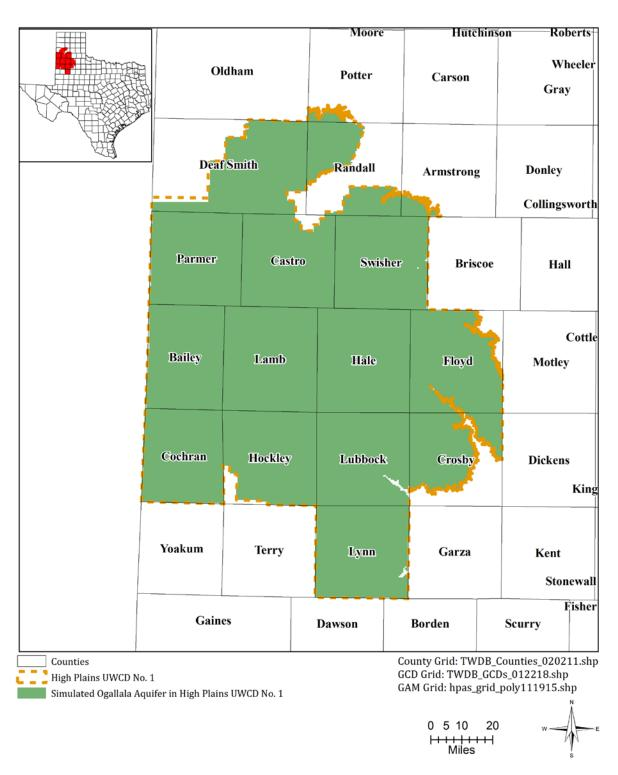


FIGURE 1. AREA OF THE GROUNDWATER AVAILABILITY MODEL FOR THE OGALLALA AQUIFER FROM WHICH THE INFORMATION IN TABLE 1 WAS EXTRACTED (THE OGALLALA AQUIFER EXTENT WITHIN THE DISTRICT BOUNDARY).

GAM Run 19-002: High Plains Underground Water Conservation District No. 1 Groundwater Management Plan March 1, 2019 Page 8 of 13

TABLE 2. SUMMARIZED INFORMATION FOR THE EDWARDS-TRINITY (HIGH PLAINS) AQUIFER FOR HIGH PLAINS UNDERGROUND WATER CONSERVATION DISTRICT NO. 1'S GROUNDWATER MANAGEMENT PLAN. ALL VALUES ARE REPORTED IN ACRE-FEET PER YEAR AND ROUNDED TO THE NEAREST 1 ACRE-FOOT.

Management Plan requirement	Aquifer or confining unit	Results
Estimated annual amount of recharge from precipitation to the district	Edwards-Trinity (High Plains) Aquifer	0
Estimated annual volume of water that discharges from the aquifer to springs and any surface-water body including lakes, streams, and rivers	Edwards-Trinity (High Plains) Aquifer	0
Estimated annual volume of flow into the district within each aquifer in the district	Edwards-Trinity (High Plains) Aquifer	4,637
Estimated annual volume of flow out of the district within each aquifer in the district	Edwards-Trinity (High Plains) Aquifer	9,187
Estimated net annual volume of flow between each aquifer in the district	From Dockum brackish portion to Edwards-Trinity (High Plains) Aquifer	1,918
	From Edwards-Trinity (High Plains) Aquifer to Ogallala Aquifer	299
	From Edwards-Trinity (High Plains) Aquifer to Dockum Aquifer	331

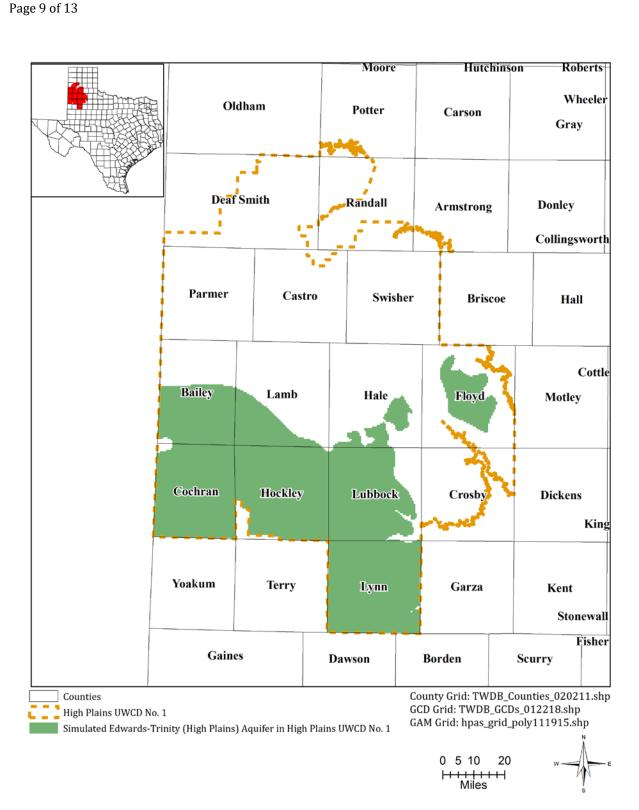


FIGURE 2. AREA OF THE GROUNDWATER AVAILABILITY MODEL FOR THE EDWARDS-TRINITY (HIGH PLAINS) AQUIFER FROM WHICH THE INFORMATION IN TABLE 2 WAS EXTRACTED (THE EDWARDS-TRINITY (HIGH PLAINS) AQUIFER EXTENT WITHIN THE DISTRICT BOUNDARY).

GAM Run 19-002: High Plains Underground Water Conservation District No. 1 Groundwater Management Plan March 1, 2019 Page 10 of 13

TABLE 3. SUMMARIZED INFORMATION FOR THE DOCKUM AQUIFER FOR HIGH PLAINS UNDERGROUND WATER CONSERVATION DISTRICT NO. 1'S GROUNDWATER MANAGEMENT PLAN. ALL VALUES ARE REPORTED IN ACRE-FEET PER YEAR AND ROUNDED TO THE NEAREST 1 ACRE-FOOT.

Management Plan requirement	Aquifer or confining unit	Results
Estimated annual amount of recharge from precipitation to the district	Dockum Aquifer	31
Estimated annual volume of water that discharges from the aquifer to springs and any surface-water body including lakes, streams, and rivers	Dockum Aquifer	124
Estimated annual volume of flow into the district within each aquifer in the district	Dockum Aquifer	4,439
Estimated annual volume of flow out of the district within each aquifer in the district	Dockum Aquifer	14,851
Estimated net annual volume of flow between each aquifer in the district	From Dockum brackish portion to Dockum Aquifer	828
	From Ogallala Aquifer to Dockum Aquifer	2,273
	From Edwards-Trinity (High Plains) Aquifer to Dockum Aquifer	331



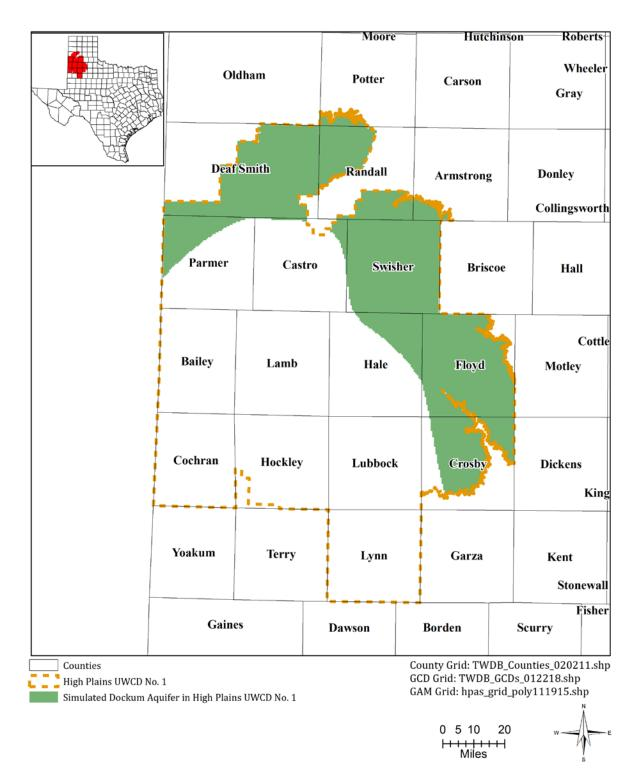


FIGURE 3. AREA OF THE GROUNDWATER AVAILABILITY MODEL FOR THE DOCKUM AQUIFER FROM WHICH THE INFORMATION IN TABLE 3 WAS EXTRACTED (THE DOCKUM AQUIFER EXTENT WITHIN THE DISTRICT BOUNDARY).

GAM Run 19-002: High Plains Underground Water Conservation District No. 1 Groundwater Management Plan March 1, 2019 Page 12 of 13

### **LIMITATIONS:**

The groundwater models used in completing this analysis are the best available scientific tools that can be used to meet the stated objectives. To the extent that this analysis will be used for planning purposes and/or regulatory purposes related to pumping in the past and into the future, it is important to recognize the assumptions and limitations associated with the use of the results. In reviewing the use of models in environmental regulatory decision making, the National Research Council (2007) noted:

"Models will always be constrained by computational limitations, assumptions, and knowledge gaps. They can best be viewed as tools to help inform decisions rather than as machines to generate truth or make decisions. Scientific advances will never make it possible to build a perfect model that accounts for every aspect of reality or to prove that a given model is correct in all respects for a particular regulatory application. These characteristics make evaluation of a regulatory model more complex than solely a comparison of measurement data with model results."

A key aspect of using the groundwater model to evaluate historic groundwater flow conditions includes the assumptions about the location in the aquifer where historic pumping was placed. Understanding the amount and location of historic pumping is as important as evaluating the volume of groundwater flow into and out of the district, between aquifers within the district (as applicable), interactions with surface water (as applicable), recharge to the aquifer system (as applicable), and other metrics that describe the impacts of that pumping. In addition, assumptions regarding precipitation, recharge, and interaction with streams are specific to particular historic time periods.

Because the application of the groundwater models was designed to address regional-scale questions, the results are most effective on a regional scale. The TWDB makes no warranties or representations related to the actual conditions of any aquifer at a particular location or at a particular time.

It is important for groundwater conservation districts to monitor groundwater pumping and overall conditions of the aquifer. Because of the limitations of the groundwater model and the assumptions in this analysis, it is important that the groundwater conservation districts work with the TWDB to refine this analysis in the future given the reality of how the aquifer responds to the actual amount and location of pumping now and in the future. Historic precipitation patterns also need to be placed in context as future climatic conditions, such as dry and wet year precipitation patterns, may differ and affect groundwater flow conditions.

GAM Run 19-002: High Plains Underground Water Conservation District No. 1 Groundwater Management Plan March 1, 2019 Page 13 of 13

## **REFERENCES:**

- Aschenbach, A., 2011, GAM Run 11-009: Texas Water Development Board GAM Run 11-009 Report, 14 p., <a href="https://www.twdb.texas.gov/groundwater/docs/GAMruns/GR11-009.pdf">https://www.twdb.texas.gov/groundwater/docs/GAMruns/GR11-009.pdf</a>.
- Deeds, N. E. and Jigmond, M., 2015, Numerical Model Report for the High Plains Aquifer System Groundwater Availability Model, 640 p. <a href="http://www.twdb.texas.gov/groundwater/models/gam/hpas/HPAS GAM Numerical Report.pdf">http://www.twdb.texas.gov/groundwater/models/gam/hpas/HPAS GAM Numerical Report.pdf</a>.
- Harbaugh, A. W., 2009, Zonebudget Version 3.01, A computer program for computing subregional water budgets for MODFLOW ground-water flow models: U.S. Geological Survey Groundwater Software.
- National Research Council, 2007, Models in Environmental Regulatory Decision Making Committee on Models in the Regulatory Decision Process, National Academies Press, Washington D.C., 287 p., <a href="http://www.nap.edu/catalog.php?record">http://www.nap.edu/catalog.php?record</a> id=11972.
- Niswonger, R. G., Panday, S., and Ibaraki, M., 2011, MODFLOW-NWT, A Newtonian formulation for MODFLOW-2005: U.S. Geological Survey Survey Techniques and Methods 6-A37, 44 p.

Texas Water Code, 2011, https://statutes.capitol.texas.gov/docs/WA/pdf/WA.36.pdf