
### GAM RUN 18-004: SOUTH PLAINS UNDERGROUND WATER CONSERVATION DISTRICT GROUNDWATER MANAGEMENT PLAN

Natalie Ballew, GIT Texas Water Development Board Groundwater Division Groundwater Availability Modeling Department 512-463-2779 March 30, 2018



Cynthia K. Ridgeway is the Manager of the Groundwater Availability Modeling Department and is responsible for oversight of work performed by Natalie Ballew under her direct supervision. The seal appearing on this document was authorized by Cynthia K. Ridgeway, P.G. 471 on March 30, 2018.

This page is intentionally blank.

### GAM RUN 18-004: SOUTH PLAINS UNDERGROUND WATER CONSERVATION DISTRICT GROUNDWATER MANAGEMENT PLAN

Natalie Ballew, GIT Texas Water Development Board Groundwater Division Groundwater Availability Modeling Department 512-463-2779 March 30, 2018

#### **EXECUTIVE SUMMARY:**

Texas State Water Code, Section 36.1071, Subsection (h) (Texas Water Code, 2015), states that, in developing its groundwater management plan, a groundwater conservation district shall use groundwater availability modeling information provided by the Executive Administrator of the Texas Water Development Board (TWDB) in conjunction with any available site-specific information provided by the district for review and comment to the Executive Administrator.

The TWDB provides data and information to the South Plains Underground Water Conservation District in two parts. Part 1 is the Estimated Historical Water Use/State Water Plan dataset report, which will be provided to you separately by the TWDB Groundwater Technical Assistance Department. Please direct questions about the water data report to Mr. Stephen Allen at 512-463-7317 or <u>stephen.allen@twdb.texas.gov</u>. Part 2 is the required groundwater availability modeling information and this information includes:

- 1. the annual amount of recharge from precipitation, if any, to the groundwater resources within the district;
- 2. for each aquifer within the district, the annual volume of water that discharges from the aquifer to springs and any surface-water bodies, including lakes, streams, and rivers; and
- 3. the annual volume of flow into and out of the district within each aquifer and between aquifers in the district.

The groundwater management plan for the South Plains Underground Water Conservation District should be adopted by the district on or before October 15, 2018, and submitted to the Executive Administrator of the TWDB on or before November 14, 2018. The current GAM Run 18-004: South Plains Underground Water Conservation District Groundwater Management Plan March 30, 2018 Page 4 of 11

management plan for the South Plains Underground Water Conservation District expires on January 13, 2019.

We used version 1.01 of the groundwater availability model for the High Plains Aquifer System (Deeds and Jigmond, 2015) to estimate the management plan information for the aquifers within South Plains Underground Water Conservation District.

This report replaces the results of GAM Run 12-006 (Wade, 2012). Tables 1 and 2 summarize the groundwater availability model data required by statute and Figures 1 and 2 show the area of the models from which the values in the tables were extracted. If, after review of the figures, the South Plains Underground Water Conservation District determines that the district boundaries used in the assessment do not reflect current conditions, please notify the TWDB at your earliest convenience.

#### **METHODS:**

In accordance with the provisions of the Texas State Water Code, Section 36.1071, Subsection (h), the groundwater availability model for the High Plains Aquifer System was used to estimate information for the South Plains Underground Water Conservation District management plan. Water budgets were extracted for the historical model period (1980 through 2012) using ZONEBUDGET Version 3.01 (Harbaugh, 2009). The average annual water budget values for recharge, surface-water outflow, inflow to the district, and outflow from the district for the aquifers within the district are summarized in this report.

#### PARAMETERS AND ASSUMPTIONS:

#### High Plains Aquifer System

- We used version 1.01 of the groundwater availability model for the High Plains Aquifer System for this analysis. See Deeds and Jigmond (2015) for assumptions and limitations of the model.
- The model has four layers which, in the area under the South Plains
  Underground Water Conservation District, represent the Ogallala Aquifer (Layer
  1), the Edwards-Trinity (High Plains) Aquifer (Layer 2), and the Dockum Units
  (Layers 3 and 4). Within the South Plain Underground Water Conservation
  District the Dockum units are not designated as part of the Dockum Aquifer.
- Water budgets for the district were determined for the Ogallala Aquifer (Layer 1) and the Edwards-Trinity (High Plains) Aquifer

GAM Run 18-004: South Plains Underground Water Conservation District Groundwater Management Plan March 30, 2018 Page 5 of 11

• The model was run with MODFLOW-NWT (Niswonger and others, 2011).

#### **RESULTS:**

A groundwater budget summarizes the amount of water entering and leaving the aquifers according to the groundwater availability model. Selected groundwater budget components listed below were extracted from the groundwater availability model results for the Ogallala and Edwards-Trinity (High Plains) aquifers located within South Plains Underground Water Conservation District and averaged over the historical calibration periods, as shown in Tables 1 through 2.

- 1. Precipitation recharge—the areally distributed recharge sourced from precipitation falling on the outcrop areas of the aquifers (where the aquifer is exposed at land surface) within the district.
- 2. Surface-water outflow—the total water discharging from the aquifer (outflow) to surface-water features such as streams, reservoirs, and springs.
- 3. Flow into and out of district—the lateral flow within the aquifer between the district and adjacent counties.
- 4. Flow between aquifers—the net vertical flow between the aquifer and adjacent aquifers or confining units. This flow is controlled by the relative water levels in each aquifer and aquifer properties of each aquifer or confining unit that define the amount of leakage that occurs.

The information needed for the district's management plan is summarized in Tables 1 through 2. It is important to note that sub-regional water budgets are not exact. This is due to the size of the model cells and the approach used to extract data from the model. To avoid double accounting, a model cell that straddles a political boundary, such as a district or county boundary, is assigned to one side of the boundary based on the location of the centroid of the model cell. For example, if a cell contains two counties, the cell is assigned to the county where the centroid of the cell is located.

GAM Run 18-004: South Plains Underground Water Conservation District Groundwater Management Plan March 30, 2018 Page 6 of 11

# TABLE 1.SUMMARIZED INFORMATION FOR THE OGALLALA AQUIFER FOR SOUTH PLAINS<br/>UNDERGROUND WATER CONSERVATION DISTRICT'S GROUNDWATER MANAGEMENT<br/>PLAN. ALL VALUES ARE REPORTED IN ACRE-FEET PER YEAR AND ROUNDED TO THE<br/>NEAREST 1 ACRE-FOOT.

Management Plan requirement	Aquifer or confining unit	Results
Estimated annual amount of recharge from precipitation to the district	Ogallala Aquifer	53,379
Estimated annual volume of water that discharges from the aquifer to springs and any surface-water body including lakes, streams, and rivers	Ogallala Aquifer	616
Estimated annual volume of flow into the district within each aquifer in the district	Ogallala Aquifer	3,124
Estimated annual volume of flow out of the district within each aquifer in the district	Ogallala Aquifer	5,567
Estimated net annual volume of flow between each aquifer in the district	Flow from Ogallala Aquifer to underlying Edwards-Trinity (High Plains) Aquifer	339

GAM Run 18-004: South Plains Underground Water Conservation District Groundwater Management Plan March 30, 2018 Page 7 of 11

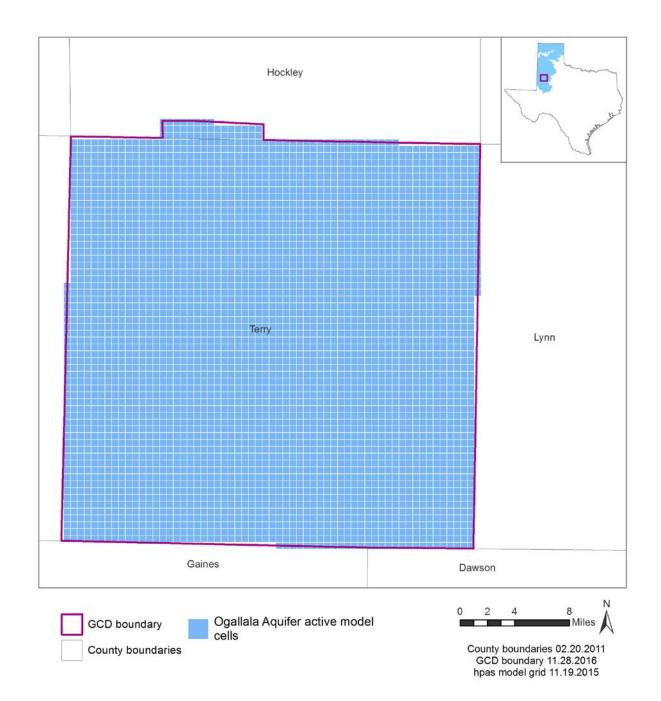


FIGURE 1. AREA OF THE GROUNDWATER AVAILABILITY MODEL FOR THE HIGH PLAINS AQUIFER SYSTEM FROM WHICH THE INFORMATION IN TABLE 1 WAS EXTRACTED (THE OGALLALA AQUIFER EXTENT WITHIN THE DISTRICT BOUNDARY). GAM Run 18-004: South Plains Underground Water Conservation District Groundwater Management Plan March 30, 2018 Page 8 of 11

# TABLE 2.SUMMARIZED INFORMATION FOR THE EDWARDS-TRINITY (HIGH PLAINS) AQUIFER FOR<br/>SOUTH PLAINS UNDERGROUND WATER CONSERVATION DISTRICT'S GROUNDWATER<br/>MANAGEMENT PLAN. ALL VALUES ARE REPORTED IN ACRE-FEET PER YEAR AND ROUNDED<br/>TO THE NEAREST 1 ACRE-FOOT.

Management Plan requirement	Aquifer or confining unit	Results
Estimated annual amount of recharge from precipitation to the district	Edwards-Trinity (High Plains) Aquifer	0
Estimated annual volume of water that discharges from the aquifer to springs and any surface-water body including lakes, streams, and rivers	Edwards-Trinity (High Plains) Aquifer	0
Estimated annual volume of flow into the district within each aquifer in the district	Edwards-Trinity (High Plains) Aquifer	5,614
Estimated annual volume of flow out of the district within each aquifer in the district	Edwards-Trinity (High Plains) Aquifer	6,746
Estimated net annual volume of flow between each aquifer in the district	Flow from Ogallala Aquifer to underlying Edwards-Trinity (High Plains) Aquifer	339
Estimated net annual volume of flow between each aquifer in the district	Flow to Edwards-Trinity (High Plains) Aquifer from underlying Dockum units	425

GAM Run 18-004: South Plains Underground Water Conservation District Groundwater Management Plan March 30, 2018 Page 9 of 11

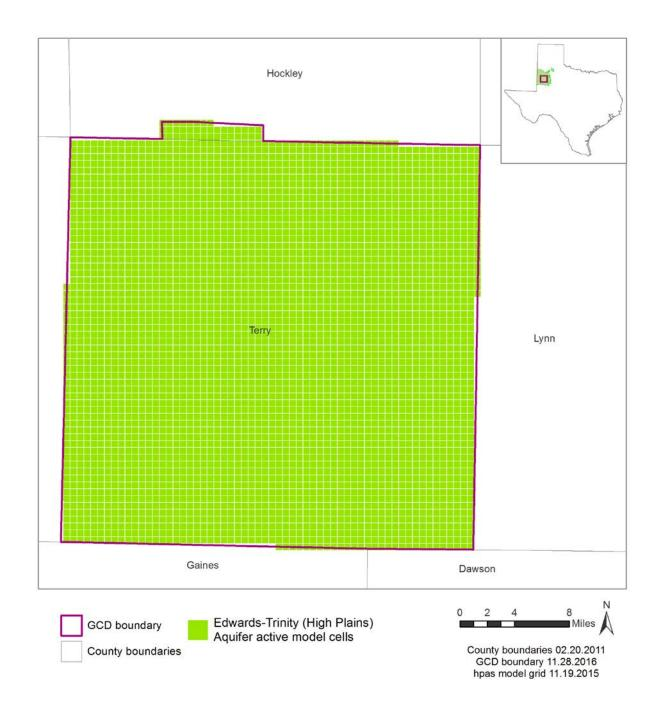


FIGURE 2. AREA OF THE GROUNDWATER AVAILABILITY MODEL FOR THE HIGH PLAINS AQUIFER SYSTEM FROM WHICH THE INFORMATION IN TABLE 2 WAS EXTRACTED (THE EDWARDS-TRINITY (HIGH PLAINS) AQUIFER EXTENT WITHIN THE DISTRICT BOUNDARY). GAM Run 18-004: South Plains Underground Water Conservation District Groundwater Management Plan March 30, 2018 Page 10 of 11

#### LIMITATIONS:

The groundwater models used in completing this analysis are the best available scientific tools that can be used to meet the stated objectives. To the extent that this analysis will be used for planning purposes and/or regulatory purposes related to pumping in the past and into the future, it is important to recognize the assumptions and limitations associated with the use of the results. In reviewing the use of models in environmental regulatory decision making, the National Research Council (2007) noted:

"Models will always be constrained by computational limitations, assumptions, and knowledge gaps. They can best be viewed as tools to help inform decisions rather than as machines to generate truth or make decisions. Scientific advances will never make it possible to build a perfect model that accounts for every aspect of reality or to prove that a given model is correct in all respects for a particular regulatory application. These characteristics make evaluation of a regulatory model more complex than solely a comparison of measurement data with model results."

A key aspect of using the groundwater model to evaluate historic groundwater flow conditions includes the assumptions about the location in the aquifer where historic pumping was placed. Understanding the amount and location of historic pumping is as important as evaluating the volume of groundwater flow into and out of the district, between aquifers within the district (as applicable), interactions with surface water (as applicable), recharge to the aquifer system (as applicable), and other metrics that describe the impacts of that pumping. In addition, assumptions regarding precipitation, recharge, and interaction with streams are specific to particular historic time periods.

Because the application of the groundwater models was designed to address regional-scale questions, the results are most effective on a regional scale. The TWDB makes no warranties or representations related to the actual conditions of any aquifer at a particular location or at a particular time.

It is important for groundwater conservation districts to monitor groundwater pumping and overall conditions of the aquifer. Because of the limitations of the groundwater model and the assumptions in this analysis, it is important that the groundwater conservation districts work with the TWDB to refine this analysis in the future given the reality of how the aquifer responds to the actual amount and location of pumping now and in the future. Historic precipitation patterns also need to be placed in context as future climatic conditions, such as dry and wet year precipitation patterns, may differ and affect groundwater flow conditions. GAM Run 18-004: South Plains Underground Water Conservation District Groundwater Management Plan March 30, 2018 Page 11 of 11

#### **REFERENCES:**

- Deeds, N. E. and Jigmond, M., 2015, Numerical Model Report for the High Plains Aquifer System Groundwater Availability Model, 640 p. <u>http://www.twdb.texas.gov/groundwater/models/gam/hpas/HPAS\_GAM\_Numerical\_Report.pdf</u>
- Harbaugh, A. W., 2009, Zonebudget Version 3.01, A computer program for computing subregional water budgets for MODFLOW ground-water flow models: U.S. Geological Survey Groundwater Software.
- National Research Council, 2007, Models in Environmental Regulatory Decision Making Committee on Models in the Regulatory Decision Process, National Academies Press, Washington D.C., 287 p., <u>http://www.nap.edu/catalog.php?record\_id=11972</u>.
- Niswonger, R. G., Panday, S., and Ibaraki, M., 2011, MODFLOW-NWT, A Newtonian formulation for MODFLOW-2005: U.S. Geological Survey Survey Techniques and Methods 6-A37, 44 p.
- Wade, S.C., 2012, GAM Run 12-006: South Plains Underground Water Conservation District Management Plan, 11 p., <u>http://www.twdb.texas.gov/groundwater/docs/GAMruns/GR12-006.pdf</u>

Texas Water Code, 2015, http://www.statutes.legis.state.tx.us/docs/WA/pdf/WA.36.pdf.